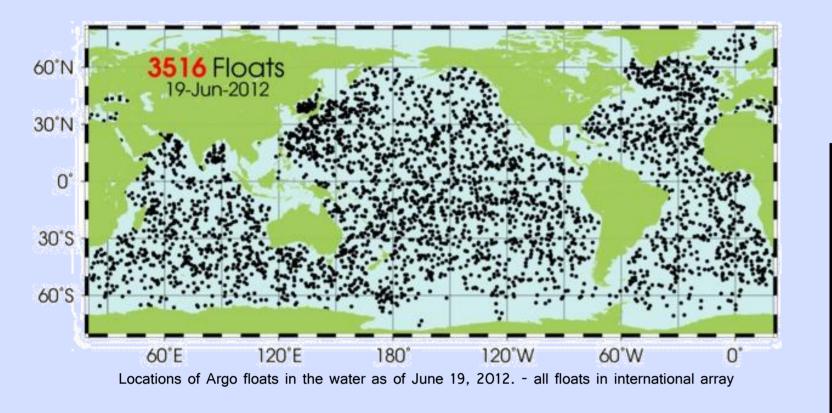
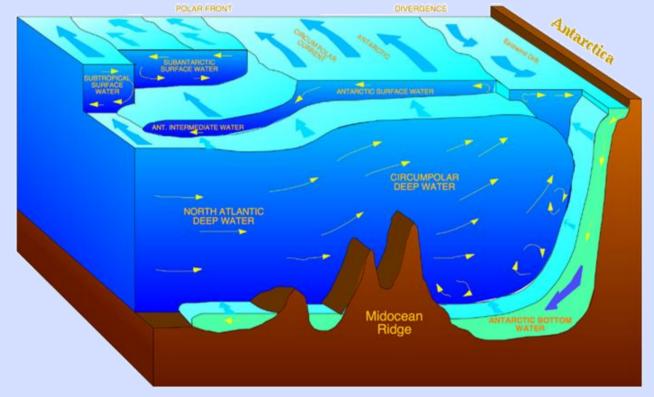


Project Objectives:

Develop knowledge and understanding of

- Argo Float technology and how it is used to gather ocean data
- Argo Float data and how they are used to understand ocean currents
- The Southern Ocean south of New Zealand






Southern Ocean Cross Section. Wikimedia Commons: Hannes Grobe

The Southern Ocean acts like a pump house for the other major oceans, drawing surface waters south towards the Antarctic Circumpolar Current (ACC), where they are modified and re-exported north as intermediate waters (500 - 1500 m depth) and bottom waters (> 4000 m depth).

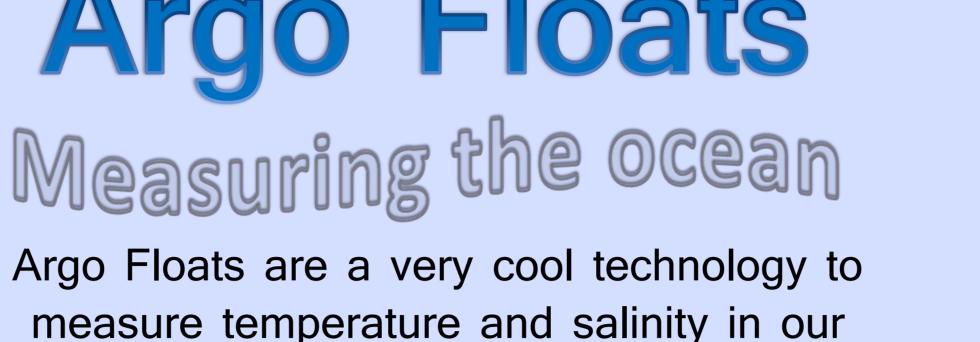
Argo Floats

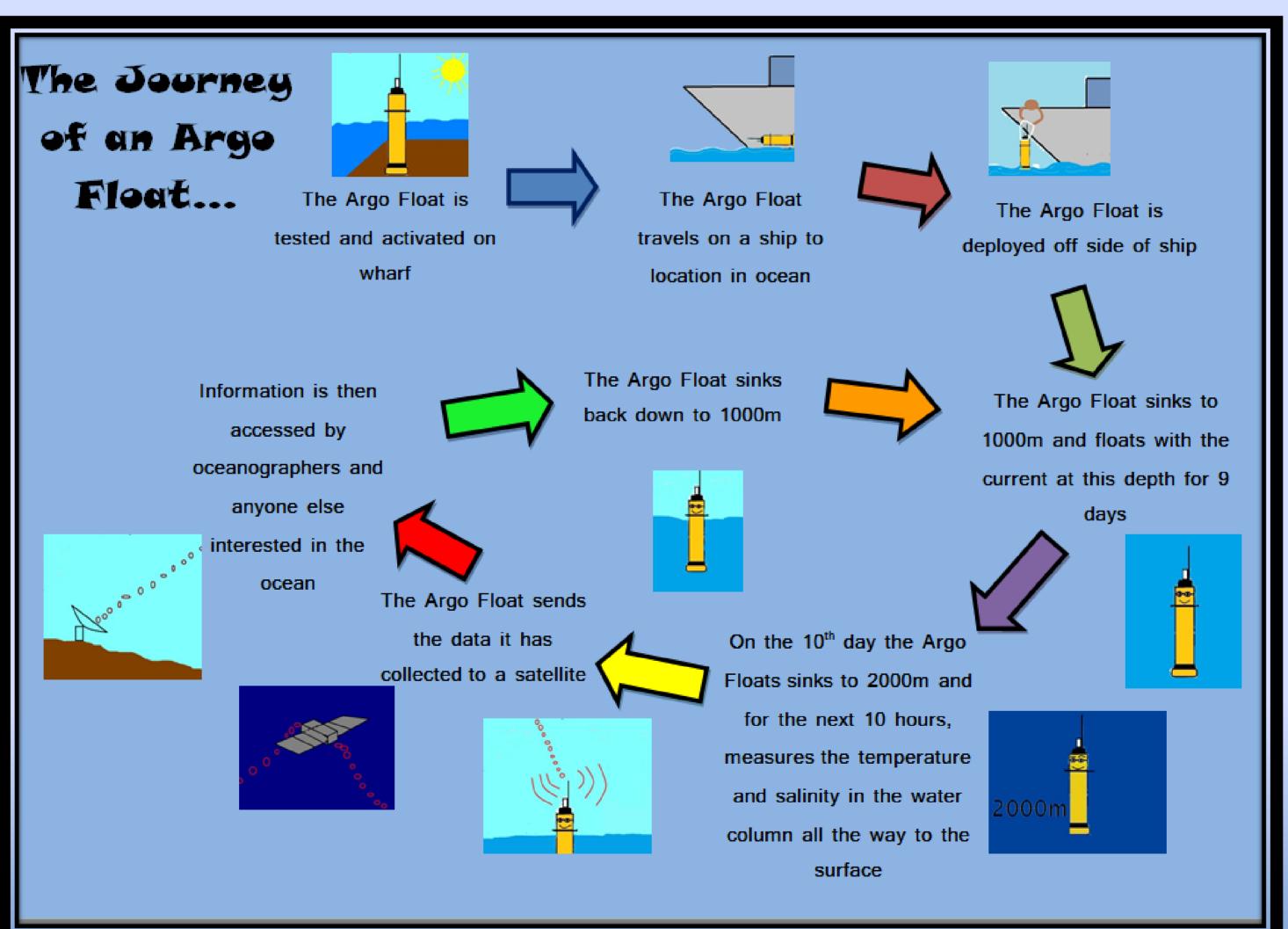
Argo Floats are a very cool technology to measure temperature and salinity in our oceans. We need this information to help us with climate, weather, and ocean research.



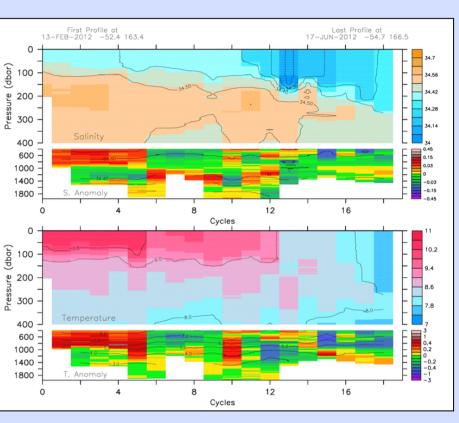








Argo data gives oceanographers and climate scientists a comprehensive ocean data set.



Argo data are easy to access and are truly global. They bring more awareness of how our oceans work and keep a watch on major temperature and salinity anomalies and changes in ocean circulation. Argo data also aid the monitoring of environmental conditions that affect fish stocks and biological productivity.

Carol Brieseman

Primary Science Teacher Fellow 2012

The New Zealand Science, Mathematics and Technology Teacher Fellowship Scheme is funded by the New Zealand Government and administered by the Royal Society of New Zealand.

Blogs and Wiki

Sea breeze@Niwa blog about time at Niwa

'Our Far South' Argo blog

Way Down South Educational wiki



Acknowledgments

I would like to thank and acknowledge Dr Phil Sutton and Dr Julie Hall for their encouragement, support and sharing of knowledge. I would also like to thank the staff at Greta Point and Mahanga Bay (NIWA) for impromptu discussions, making me feel welcome and allowing me to 'help' with their work.

